Intro – The Priest Farm

10

- Consists of 75 acres on Sullivan Ave,
- Adjacent to 14 acres near Pierce Rd (Knights of Columbus)
- Adjacent to 19 acres owned by the South Windsor Land Trust
- <u>The original farm dates to 1823</u> and remained in the same family until the Town Of South Windsor purchased the property in1998 (in partnership with the Trust for Public Land) --Utilizing Open Space Bond Funds
- The Town currently leases the farmland to a local farmer

<u>Priest Farm Planning Team</u>

- Saud M. Anwar
- Patricia Botteron
- John Caldwell
- Thomas Delnicki
- Stephanie Dexter
- Mary Etter
- Raymond Favreau
- Jeffery Folger (Co-Chair)
- Katie Graham
- Sandy Jeski
- Michele Lipe
- Virginia Macro
- John Mitchell
- Andrew Paterna (Co-Chair)
- Elizabeth Pendleton
- Charles (Tim) Shepard
- Janice Snyder
- Elizabeth Warren
 Official Town Recorder: Deborah Reid

Town Council **Open Space Task Force** Parks & Recreation Dept **Town Council** Planning & Zoning Commission Library Parks & Recreation Dept **Planning Dept** Park & Recreation Commission Agricultural Land Preservation Adv Comm **Planning Dept** Historic District Commission SW Rotary Club SW FOOD Alliance **Town Council** SW Land Trust **Town Council** Inlands-Wetlands/Conservation Commission

Priest Farm Aerial View



 As the only publicly owned remnant of a working farm, the site will serve to help preserve the key elements of the cultural landscape of the town's history

 Funding for this Feasibility Study was supported by a \$24,000 grant awarded by the State Office for Historic Preservation, and by a \$4,000 grant awarded by the South Windsor Community Foundation

Priest Farm Aerial View



Physical Features:

 While the original farmhouse has important historical significance, one of the most outstanding features of the farm is a CEMENT SILO located directly behind the farmhouse



Cement Silo @ Priest Farm




South Windsor Agriculture, Arts & Nature Center (Priest Farm)

- Referenced--Town Plan of Conservation and Development
- Identified as a 'valuable asset' and 'value to the town' by:
 South Windsor Agricultural Land Preservation Advisory Commission
 Open Space Task Force
- Potential for developing Community Gardens at this site
- Potential future home for the South Windsor Farmers Market

 The South Windsor Town Council supported this project and approved a resolution creating this Planning Committee

The Farmhouse -- built in 1823



2023 will be the 200th Anniversary



The Farmhouse – present day-side view



11

The Farmhouse—Present Day



Priest Farmhouse—present day



Priest Farmhouse—present day



Priest Farm—present day



Town Council Resolution – Approved June 2015

Created a bipartisan committee for planning--the South Windsor Agricultural, Arts and Nature Center on the Priest Farm

 The purpose of the committee is to help create a project celebrating the farm heritage of South Windsor

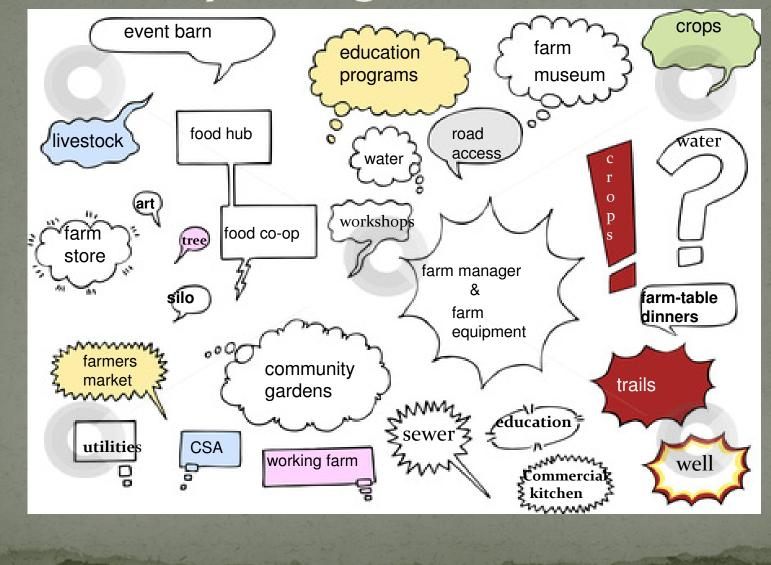
The farm can become a source of education
The farm can create access to a beautiful open space near the center of town

Our Process:

Monthly meetings have been held since June 2014

- We conducted visits to 5 Community Farms in CT
- We received grant funding for the initial feasibility study
- We Accepted the consulting team's final report

Monthly Meetings: ideas, discussions...



18

The Community Farm Visits

- Auer Farm Bloomfield
- Massaro Community Farm Woodbridge
- Northwest Park Windsor
- Strong Family Farm Vernon
- Wind Hill Community Farm Glastonbury
- Lessons Learned:
- Some farms owned by a town, some by a 501(c)3
- Some hired resident farm/manager
- All stated the need for financial sustainability
- All include educational programs as part of a successful community farm
- All include active farming and community gardens

Consultant Report/Findings

PRIEST FARM FEASIBILITY REPORT & CONCEPT PLAN

TOWN OF SOUTH WINDSOR, CT 1407 SULLIVAN AVE, SOUTH WINDSOR, CT







MAY 16. 2016

NELSON EDWARDS COMPANY ARCHITECTS, LLC 1136 MAIN STREET, BRANFORD, CT 06405

> ELMORE DESIGN COLLABORATIVE, INC. 615 MATHER STREET, SUFFIELD, CT 06078

ECONOMIC STEWARDSHIP. INC. 26 WEST PINE STREET, STURGEON BAY, WI 54235

GNCB CONSULTING ENGINEERS, P.C. 130 ELM STREET P.O. BOX 802 OLD SAYBROOK, CT 06475

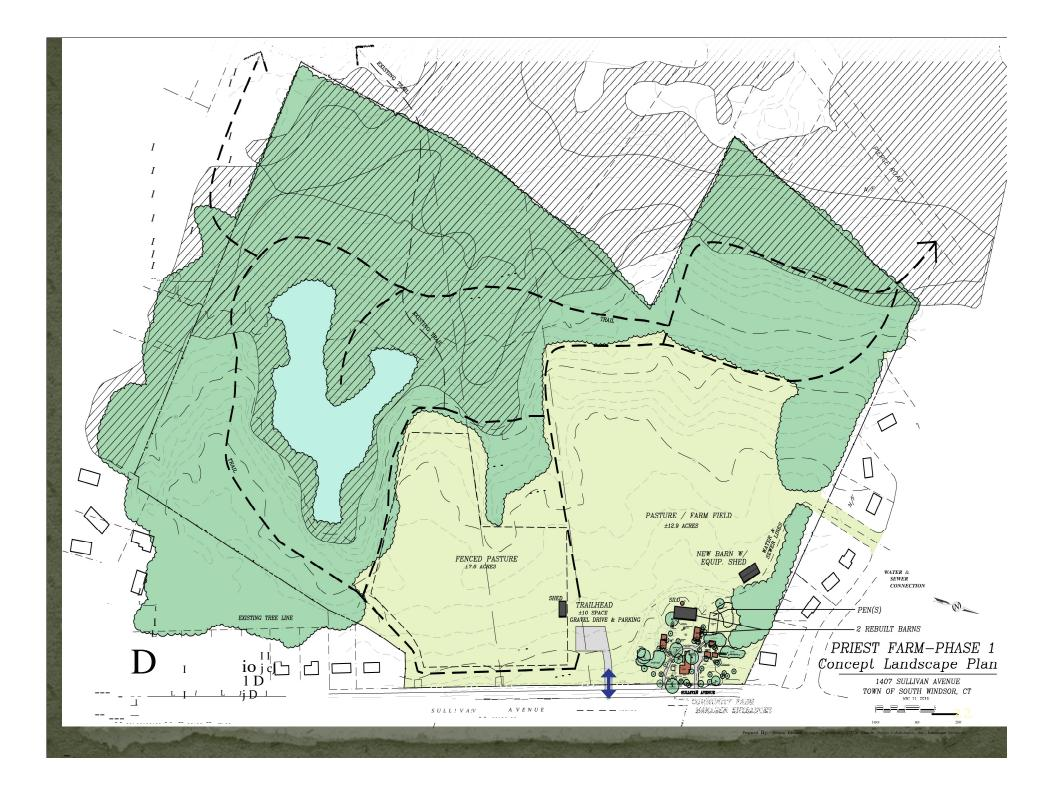


Phase I

create trails- with historical markers, develop drawings/plans, rehab farmhouse, install water and sewer to farm, begin site work

fence pastures, install gravel drive and trailhead, site improvements around farmhouse

Phase I Concept Drawing



Phase II

rehab SILO, establish produce & livestock plan, enclose pastures, clear area for community gardens, rehab & restore outbuildings, site work for outbuildings

> install water to community gardens, construct shade & picnic pavilion

> Phase II Concept Drawing



Phase III

construct a community event barn, install water & sewer for barn, install site lighting, gravel base for driveway and parking

create business plan, food hub, commercial kitchen, event center, develop paved access to farm, develop museum partnership

PHASE III Concept Drawing



1. Phase I Estimate (\$700,000-\$820,000)

create Trails, develop drawings/plans, rehab farmhouse, begin site work, install water and sewer to farm, fence pastures, install gravel drive and trailhead, site improvements around farmhouse

2. Phase II Estimate (\$570,000-\$650,000)

rehab SILO, establish produce & livestock plan, enclose pastures, clear area for community gardens, rehab & restore outbuildings, site work for outbuildings,

install water to community gardens, construct shade & picnic pavilion

3. Phase Estimate III (\$4-\$5 Million)

construct a community event barn; install water & sewer for barn; install site lighting, gravel base for driveway and parking, create business plan, food hub, commercial kitchen, event center, develop paved access to farm, plan museum partnership

Where do we go from here?

 Secure the farmhouse—with Town Council funding
 Secure the \$9,000 Eversource easement fee for house repairs
 Secure Town Council input/support to continue the project
 Involve surrounding neighborhood in discussions
 Search grant funding applications and fund raising programs in planning for Phase I recommendations

Potential Grant Funding Sources:

Hartford Foundation for Public Giving State Office of Historic Preservation Connecticut Dept. of Agriculture Connecticut Dept. of Economic & Community Development CT Trust for Historic Preservation The 1772 Foundation Historic New England Foundation South Windsor Community Foundation

OUR GOAL

Celebrate the 200th Anniversary of the Priest Farm in 2023---and the Grand Opening of:

The South Windsor Community Farmhouse

You can follow this project on the Town of South Windsor webpage: